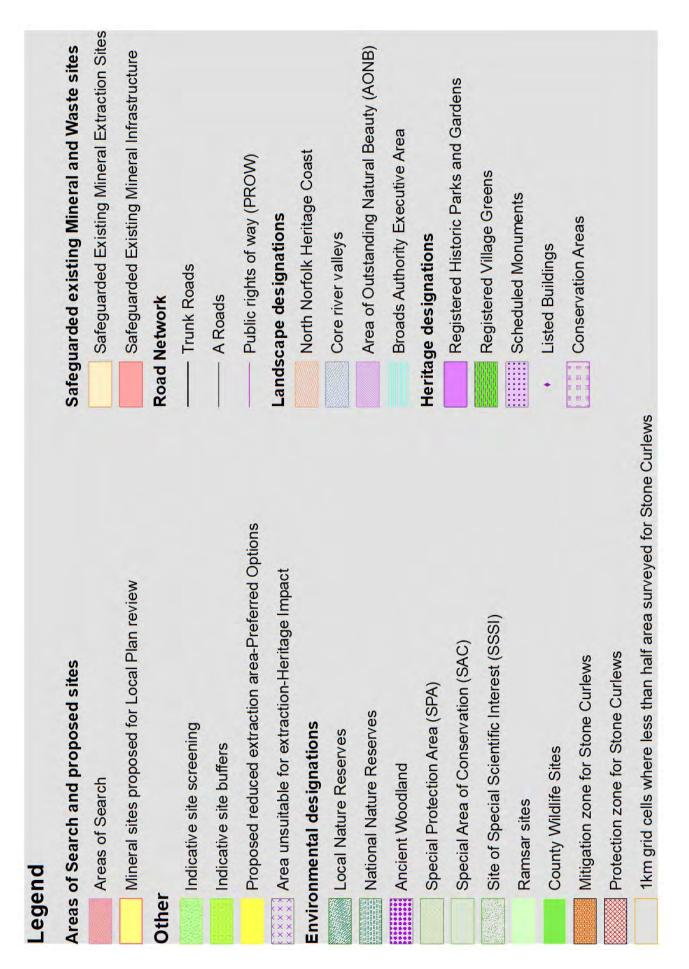
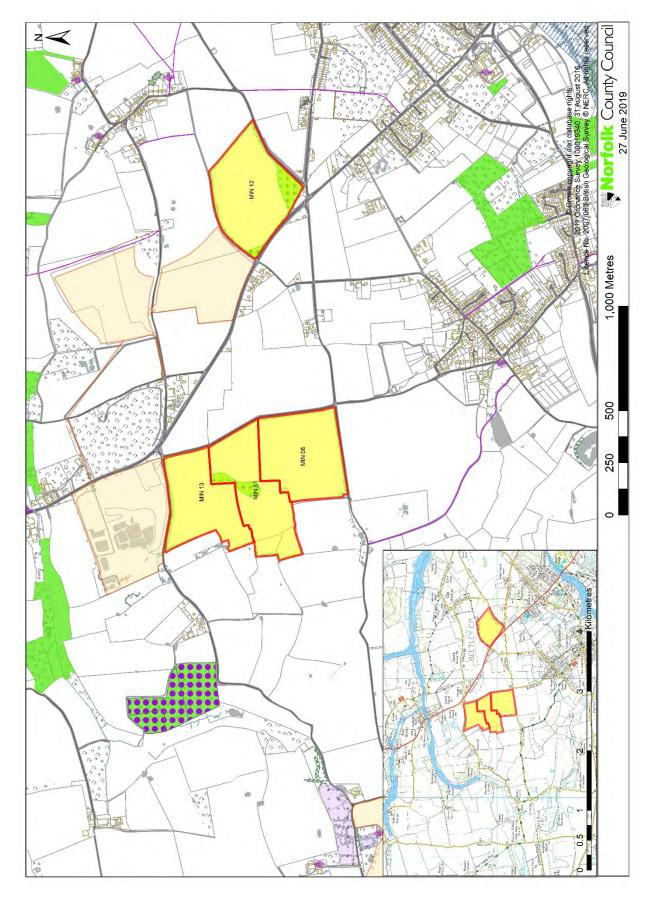
# Appendix C – Maps of proposed mineral extraction sites

			Page
Map Legend			
Breckland sites			
MIN 12	land north of Chapel Lane, Beetley		C4
MIN 51 & MIN	13	land west of Bilney Road, Beetley	C4
MIN 08	land no	orth of Stoney Lane, Beetley	C4
MIN 23	land north of Back Lane, Beeston		C5
MIN 200	land west of Cuckoo Lane, Carbrooke		C6
MIN 116	land at Woodrising Road, Cranworth		
MIN 35	land at Heath Road, Eccles		
MIN 102	land at North Farm, south of the River Thet, Snetterton		
MIN 201	land at	Swangey Farm, north of North Road, Snetterton	C9
Broadland sites			C10
MIN 55	land at	Keepers Cottage, Attlebridge	C10
MIN 202	land so	outh of Reepham Road, Attlebridge	C10
MIN 48	land at	Swannington Bottom Plantation, Felthorpe	C10
MIN 37	land at	Mayton Wood, Coltishall Road, Buxton	C11
MIN 64	land at	Grange Farm, Buxton Road, Horstead	C11
MIN 65	land no	orth of Stanninghall Quarry	C12
MIN 96	land at	Grange Farm, Spixworth	C13
MIN 213	land at	Mansom Plantation, Stratton Strawless	C14
Great Yarmouth sites			C15
MIN 203	land no	orth of Welcome Pit, Burgh Castle	C15
MIN 38	land at	Waveney Forest, Fritton	C16
King's Lynn and West Norfolk Sites			C17
MIN 6	land of	f East Winch Road, Mill Drove, Middleton	C17
MIN 45	land north of Coxford Abbey Quarry, East Rudham		C18
MIN 204	land north of Lodge Road, Feltwell		
MIN 19 & MIN	205	land north of the River Nar, Pentney	C20
MIN 74	land at	t Turf Field, Watlington Road, Tottenhill	C21
MIN 77	land at	Runns Wood, south of Whin Common Road, Tottenhill	C21

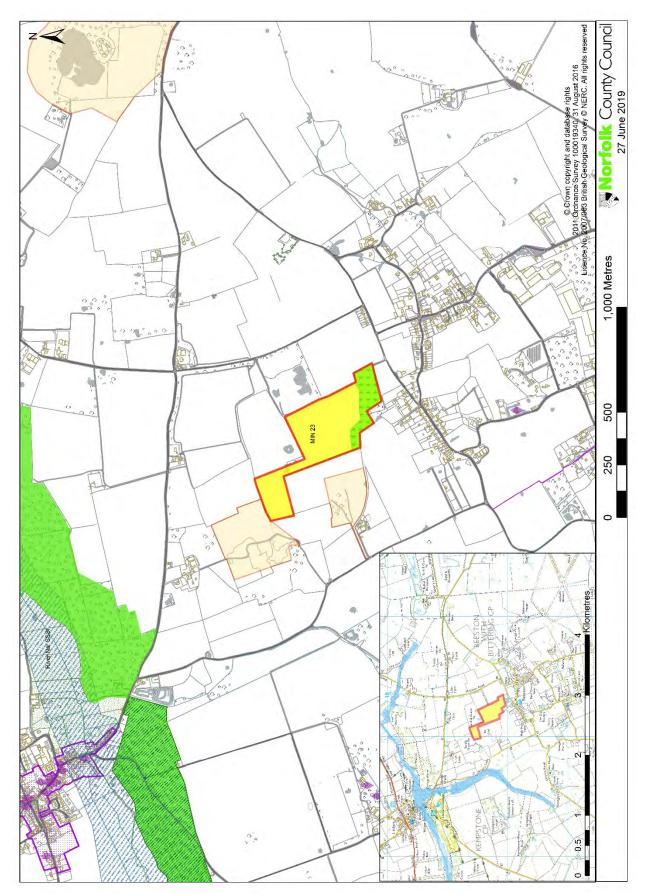
		Page
MIN 206	land at Oak Field, west of Lynn Road, Tottenhill	C21
MIN 32	land west of Lime Kiln Road, West Dereham	C22
Silica Sand		C23
MIN 40	land east of Grandcourt Farm, East Winch	C23
SIL 01	land at Mintlyn South, Bawsey	C24
AOS E	land to the north of Shouldham	C25
AOS F	land to north of Stow Bardolph	C26
AOS I	land to the east of South Runcton	C27
AOS J	land to the east of Tottenhill	C28
SIL 02	land at Shouldham and Marham	C29
North Norfolk sites		
MIN 69	land north of Holt Road, Aylmerton	C30
MIN 71	land west of Norwich Road, Holt	C31
MIN 115	land at Lord Anson's Wood, near North Walsham	C32
MIN 207	land at Pinkney Field, Briston, Edgefield	C33
MIN 208	land south of Holt Road, East Beckham	C34
South Norfolk sites		
MIN 209	land adjacent to the A143, Earsham (Extension Area 1)	C35
MIN 210	land adjacent to the A143, Earsham (Extension Area 2)	C35
MIN 211	land west of Bath Hills Road, Earsham (Extension Area 3)	C35
MIN 25	land at Manor Farm (between Loddon Road & Thorpe Road), Haddiscoe	C36
MIN 92	land east of Ferry Lane, Heckingham	C37
MIN 212	land south of Mundham Road, Mundham	C38

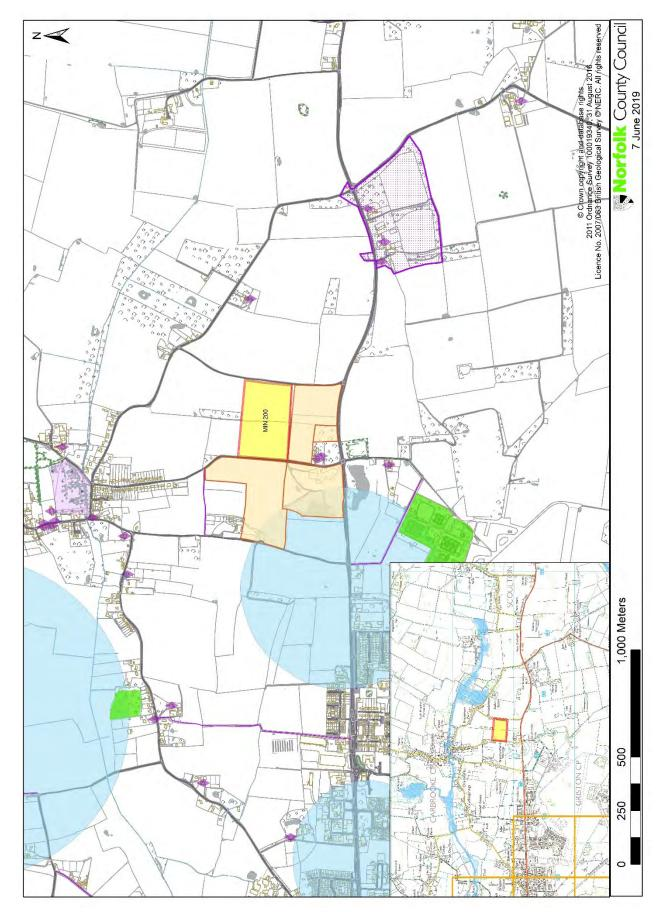


Proposed sites in Beetley: MIN 08 – land north of Stoney Lane, MIN 12 – land north of Chapel Lane, MIN 13 & MIN 51 – land west of Bilney Road



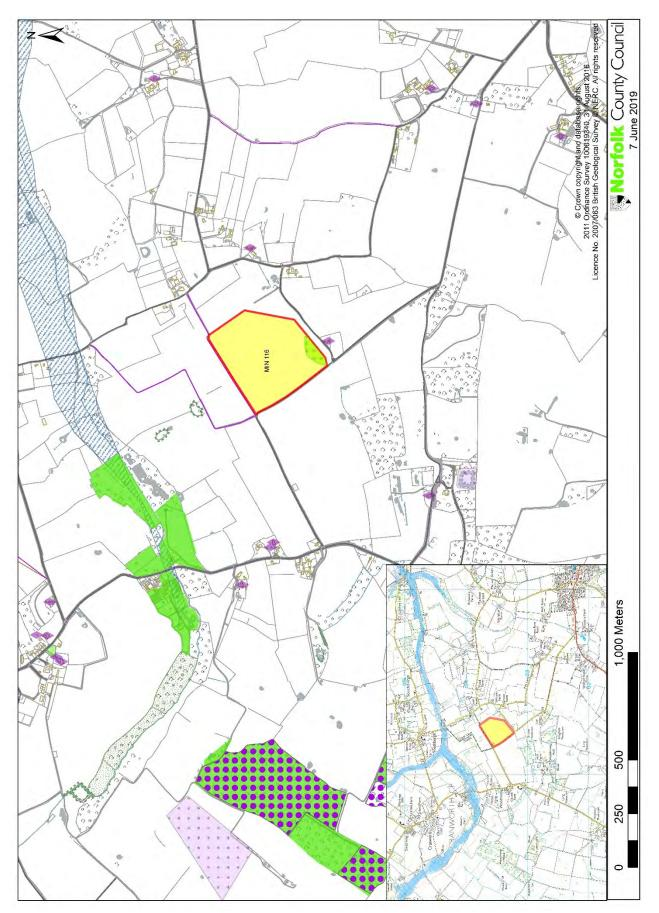
MIN 23 - land north of Back Lane, Beeston



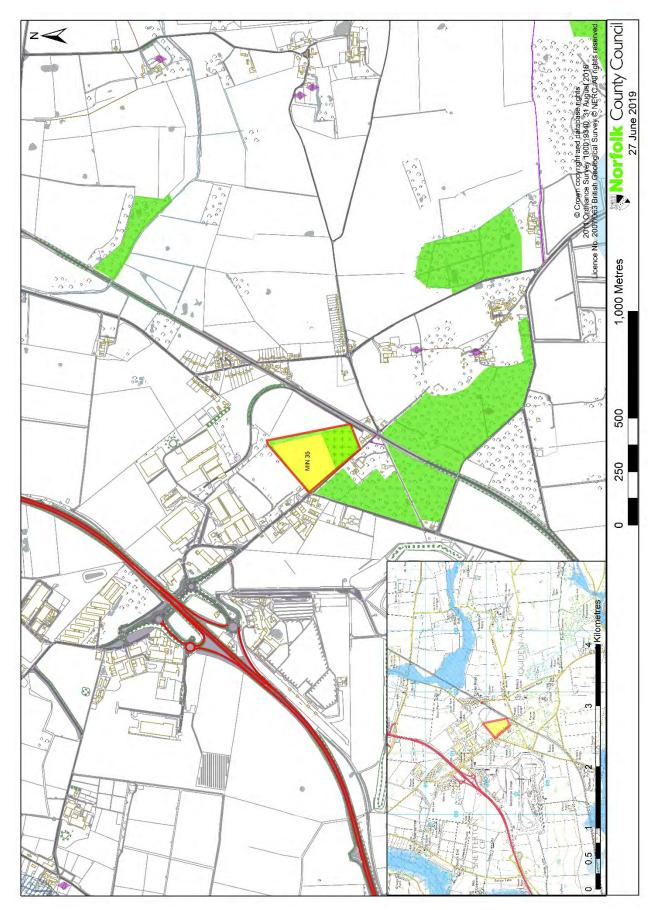


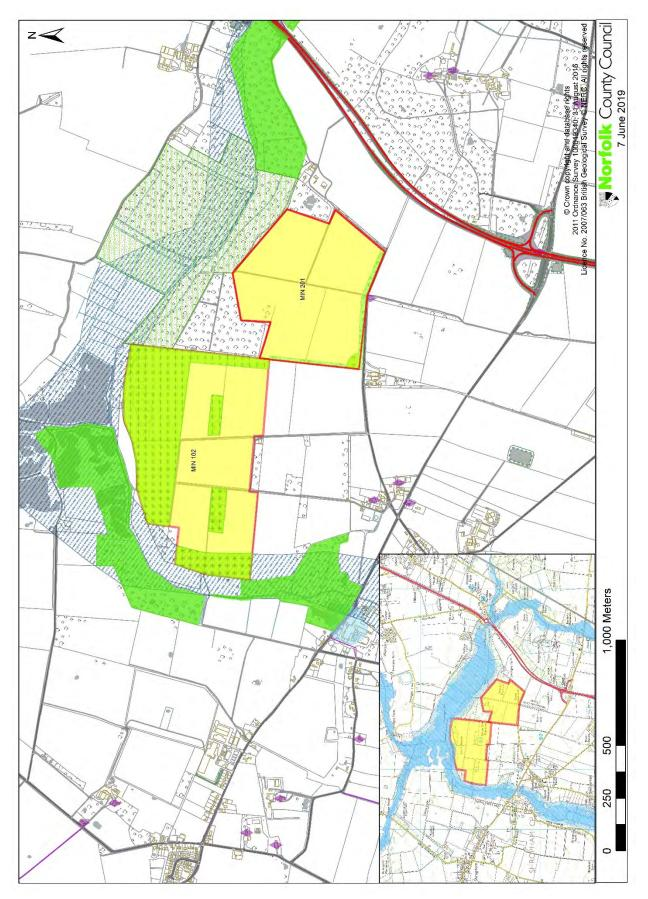
MIN 200 - land west of Cuckoo Lane, Carbrooke



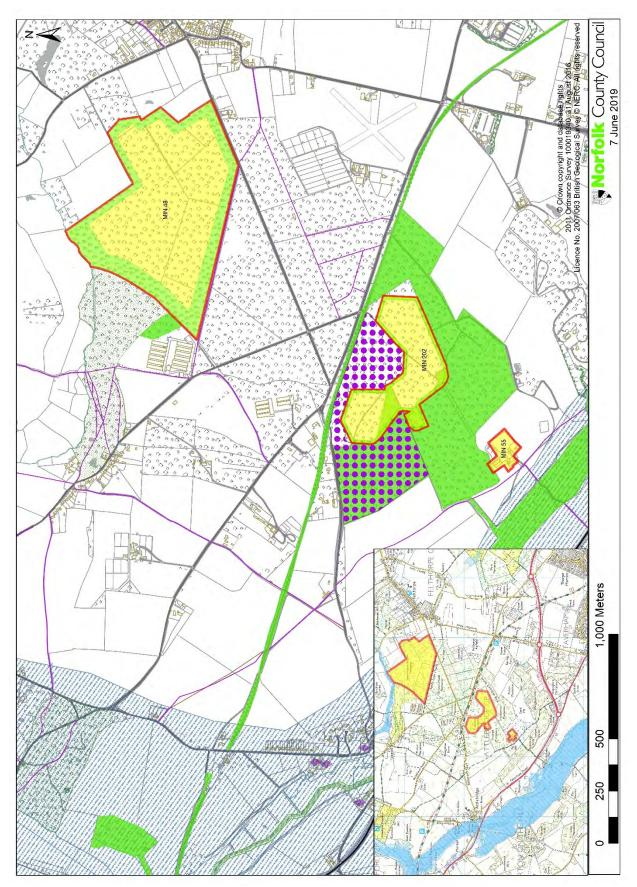


MIN 35 – land at Heath Road, Eccles

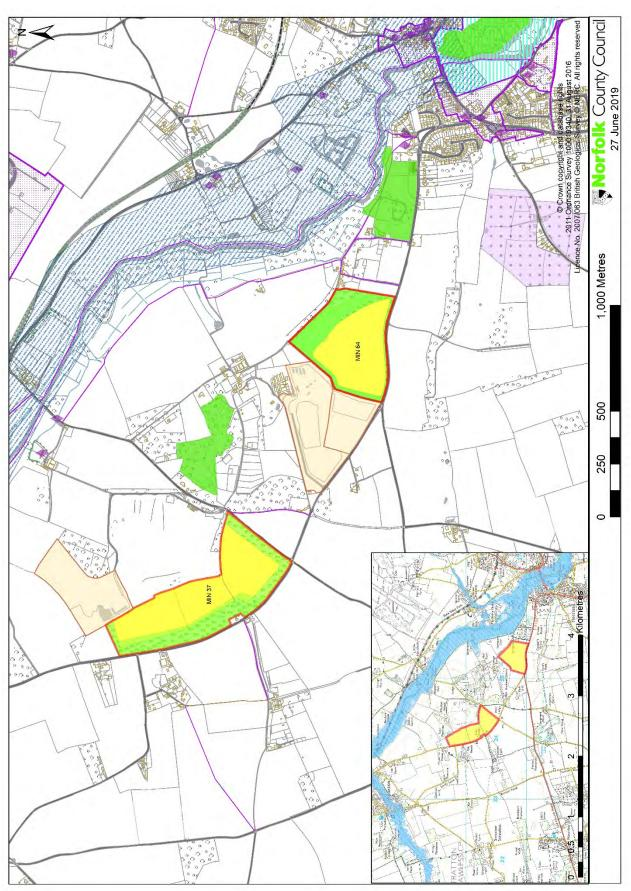




Proposed sites at Snetterton: MIN 102 – land at North Farm, south of the River Thet and MIN 201 – land at Swangey Farm, north of North Road

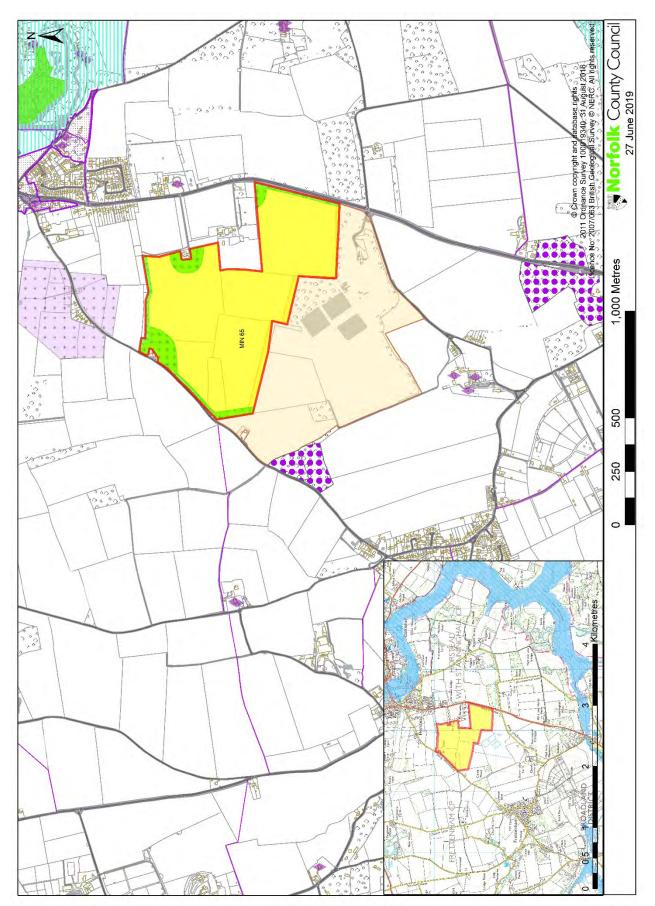


Proposed sites in Attlebridge: MIN 55 - land at Keepers Cottage, MIN 202 - land south of Reepham Road and MIN 48 - land at Swannington Bottom Plantation, Felthorpe

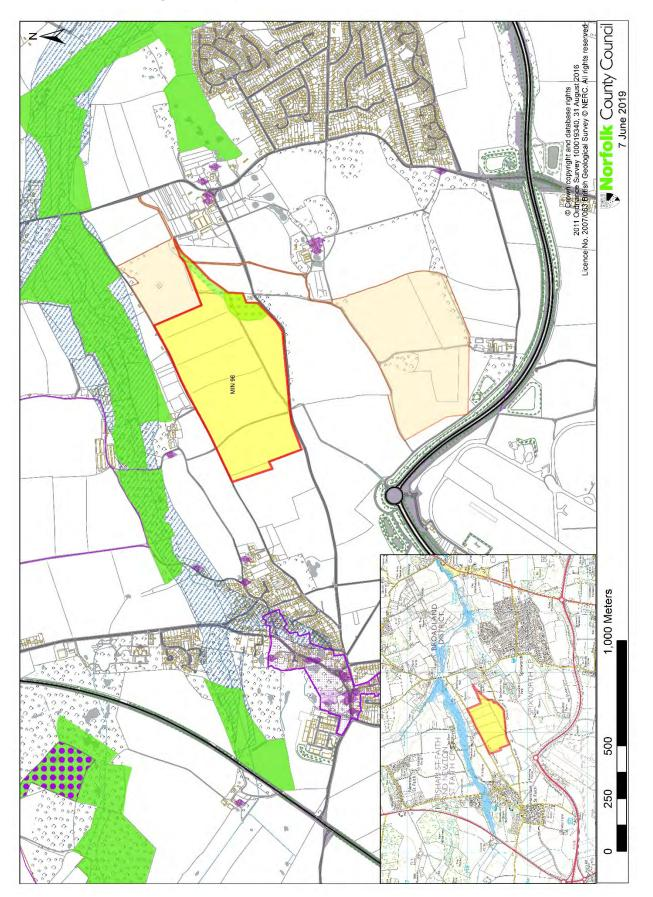


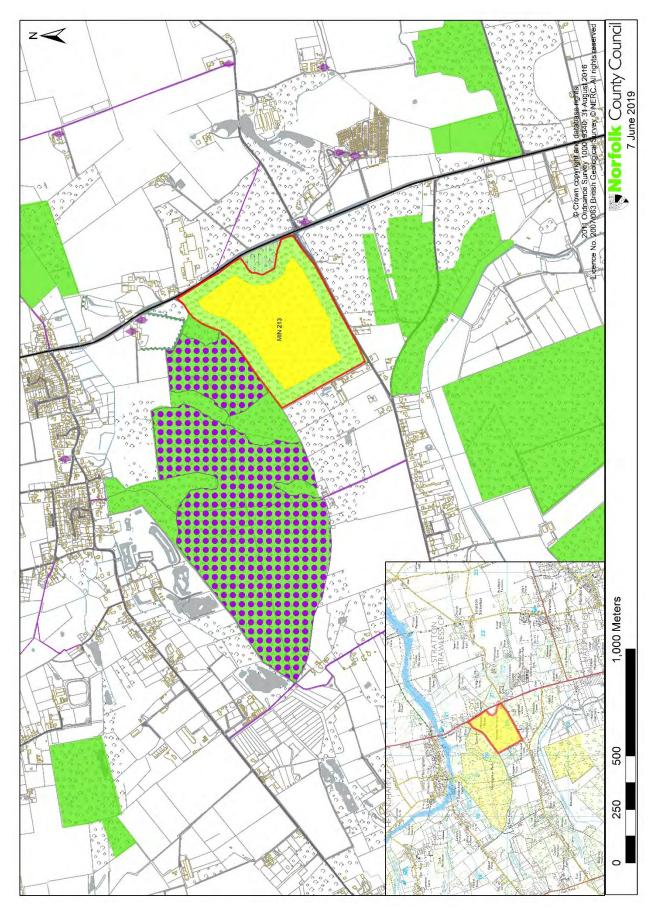
Proposed sites: MIN 37 - land at Mayton Wood, Coltishall Road, Buxton and MIN 64 - land at Grange Farm, Buxton Road, Horstead

MIN 65 - land north of Stanninghall Quarry

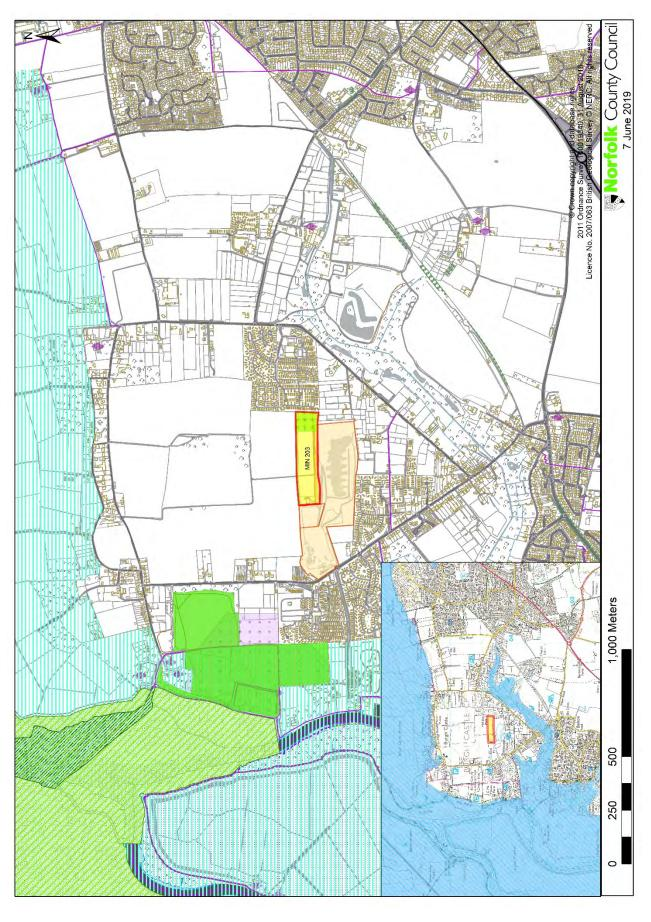


MIN 96 - land at Grange Farm, Spixworth



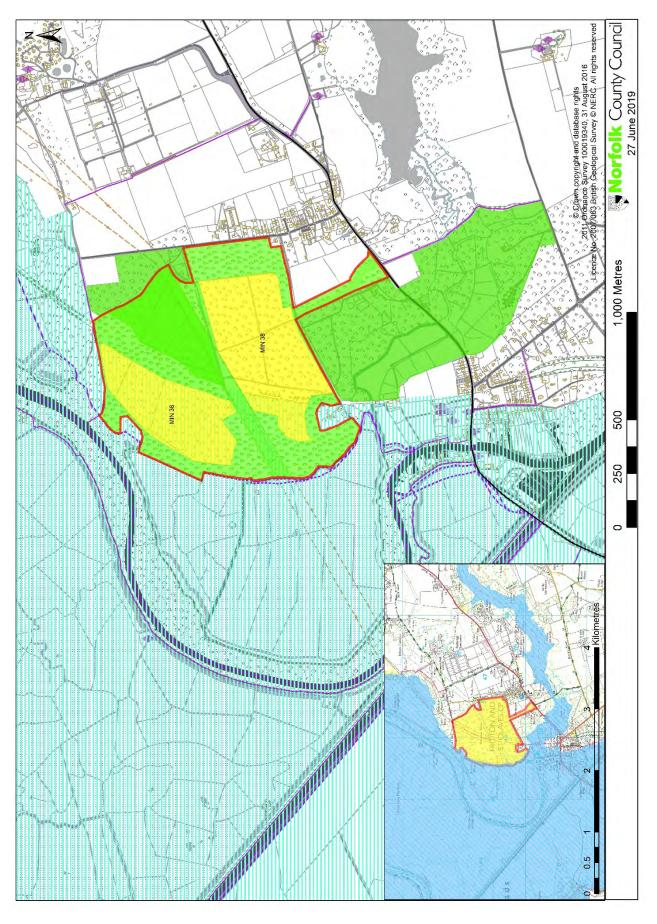


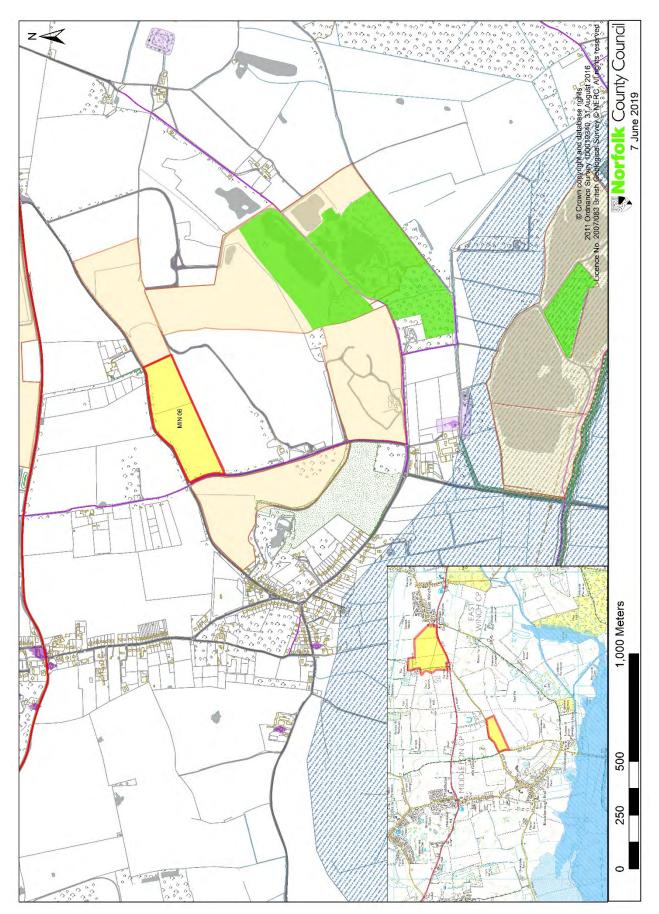




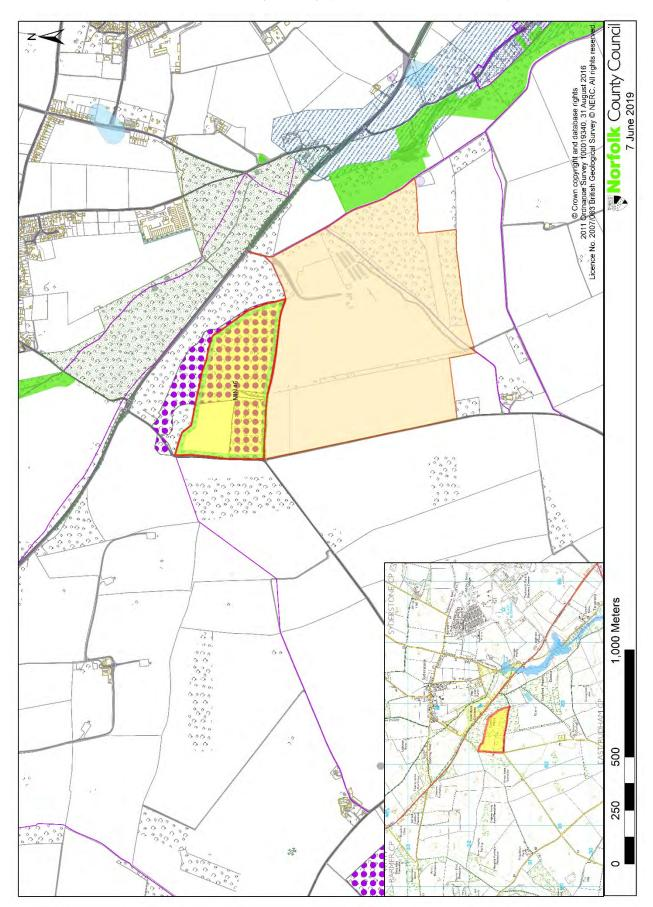
## MIN 203 - land north of Welcome Pit, Burgh Castle

#### MIN 38 - land at Waveney Forest, Fritton



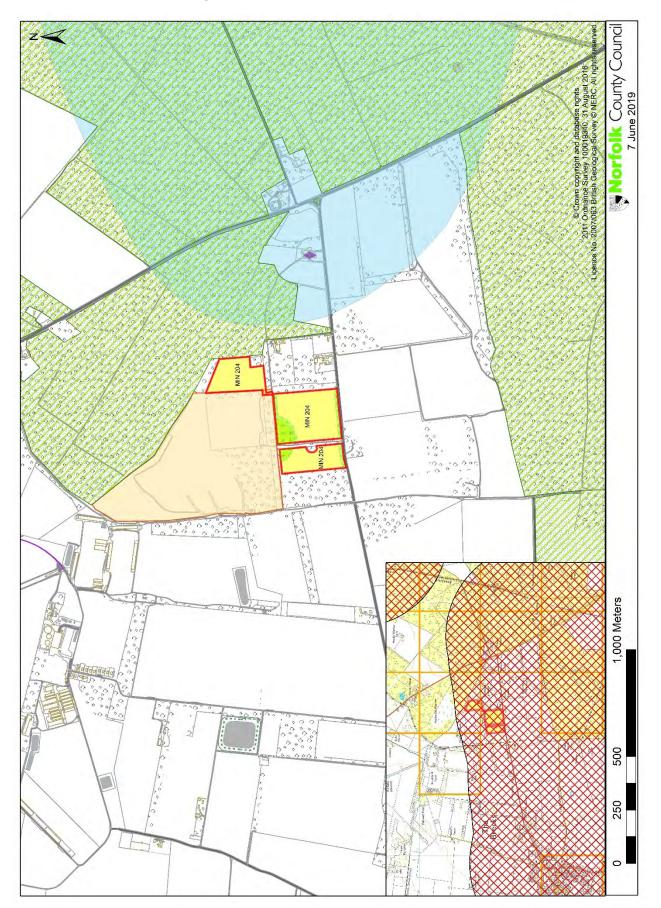


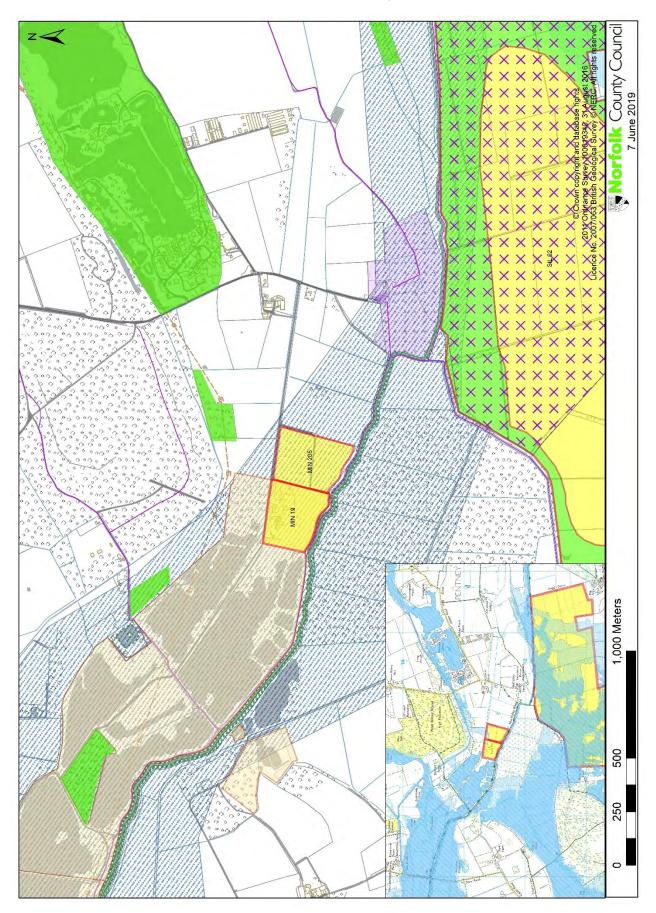
MIN 6 - land off East Winch Road, Mill Drove, Middleton




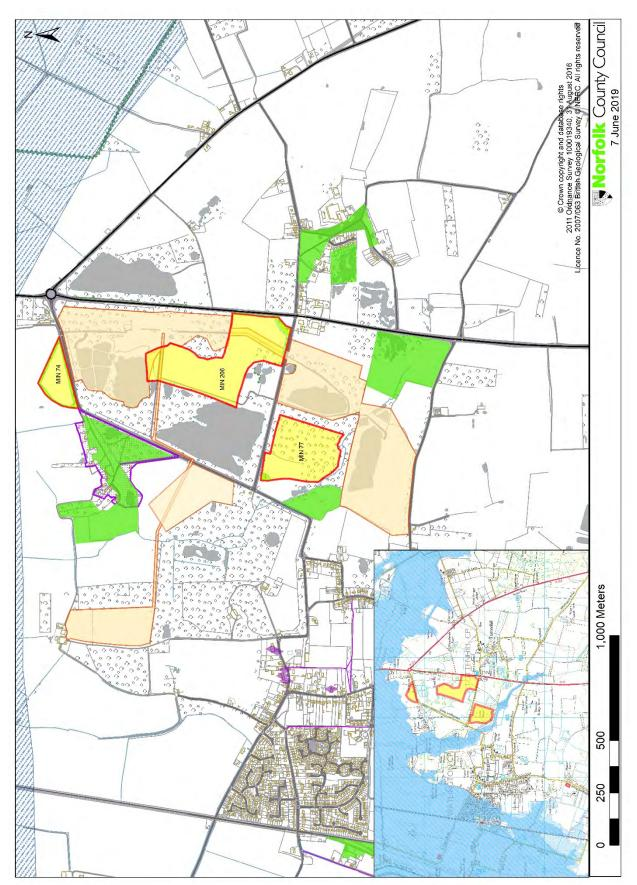
MIN 45 - land north of Coxford Abbey Quarry (south of Fakenham Road), East Rudham

MIN 204 - land north of Lodge Road, Feltwell

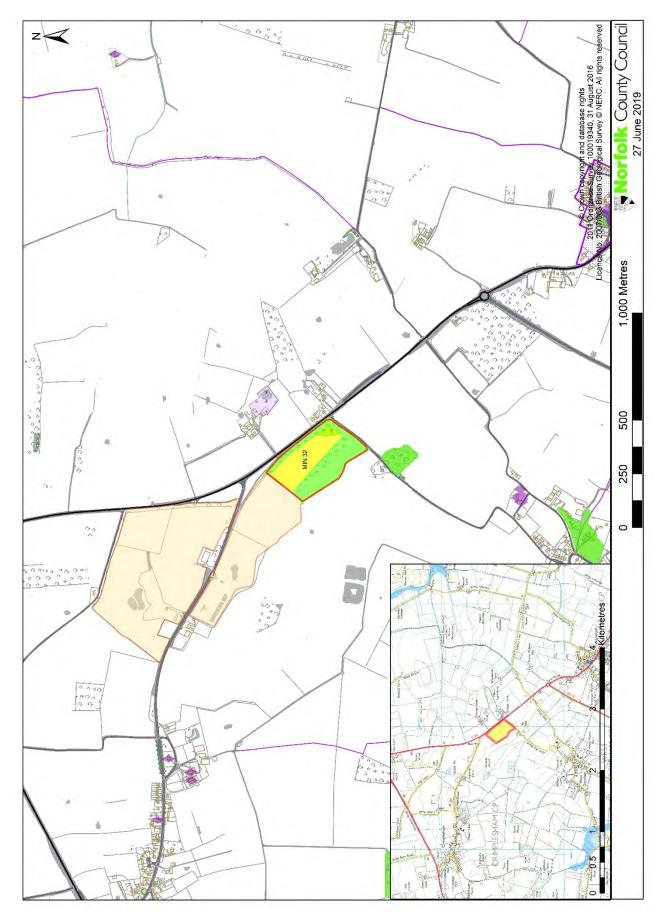




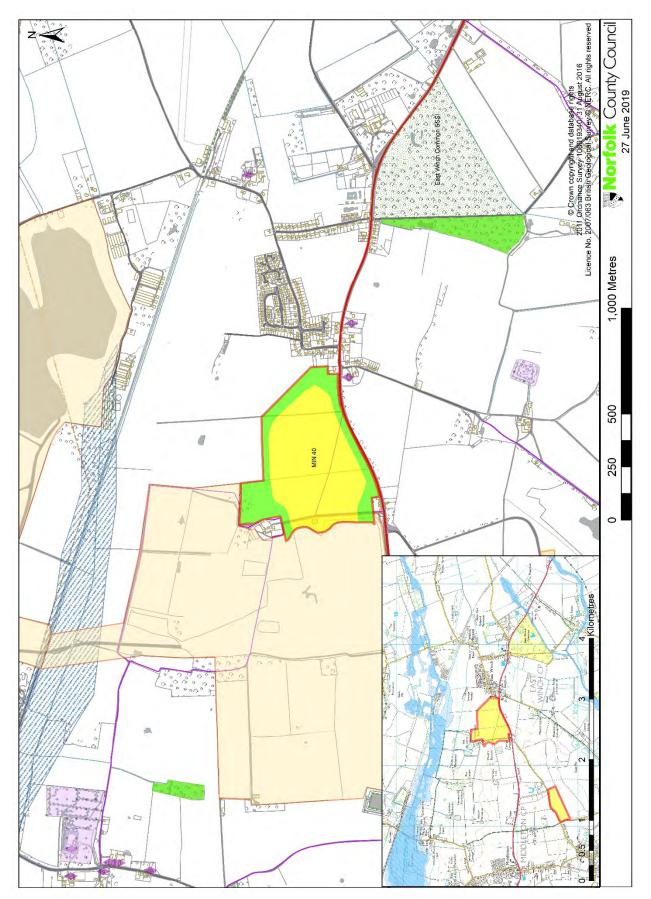




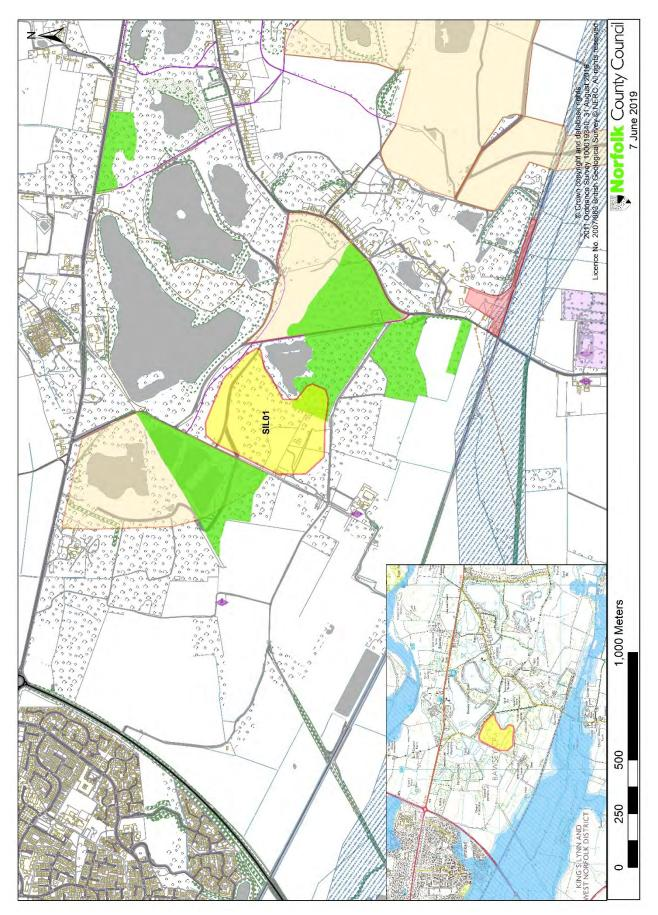
Proposed sites at Tottenhill: MIN 74 - land at Turf Field, MIN 77 - land at Runns Wood and MIN 206 - land at Oak Field



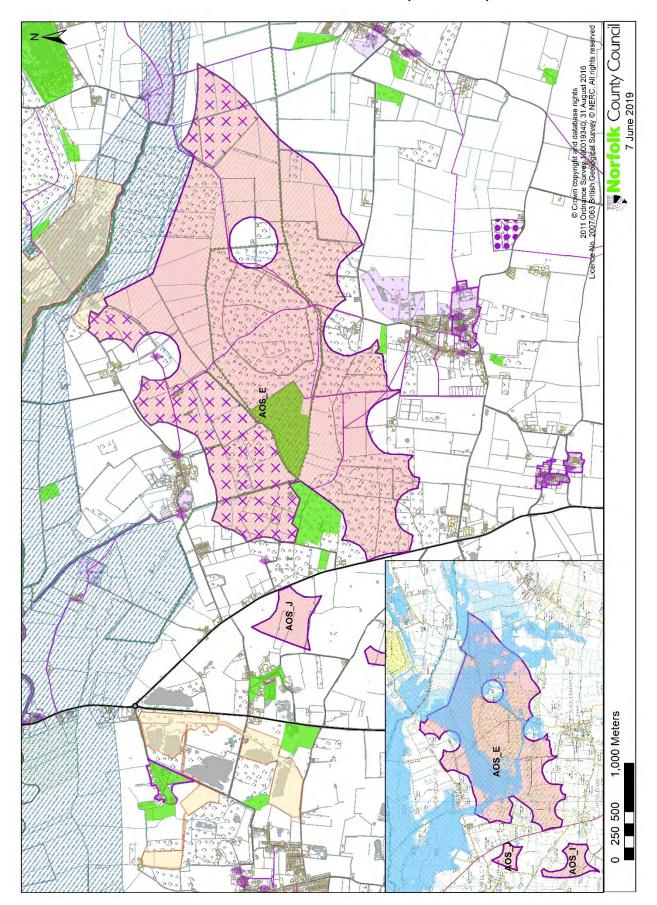
MIN 32 - land west of Lime Kiln Road, West Dereham



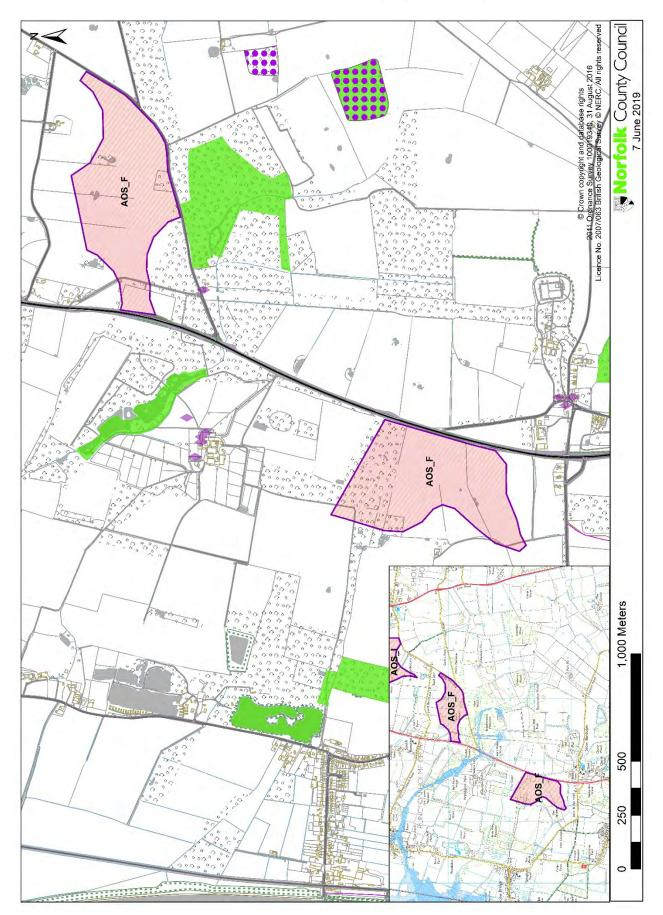
MIN 40 - land east of Grandcourt Farm, East Winch (silica sand)



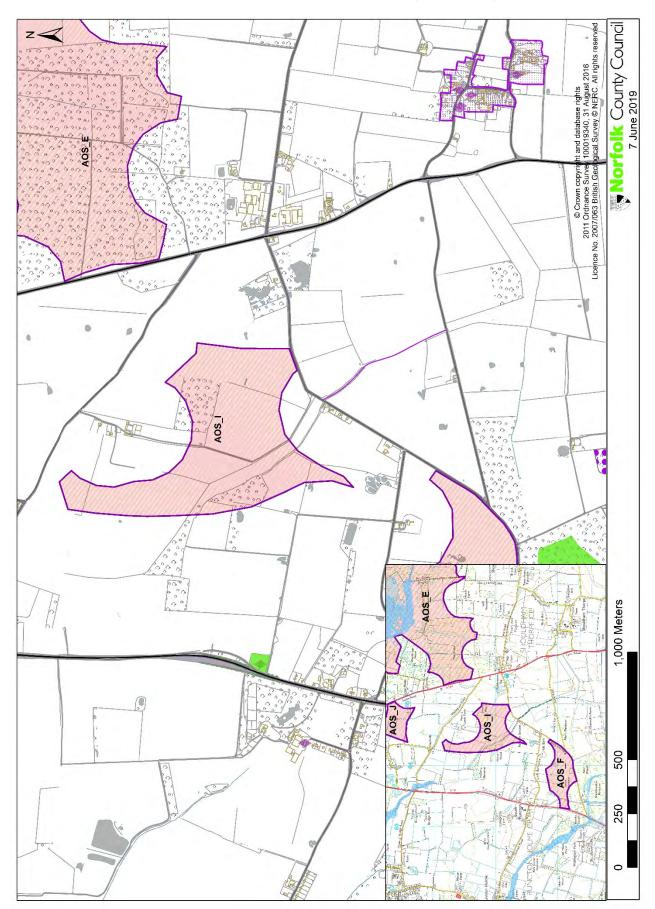
## SIL 01 - land at Mintlyn South, Bawsey (silica sand)



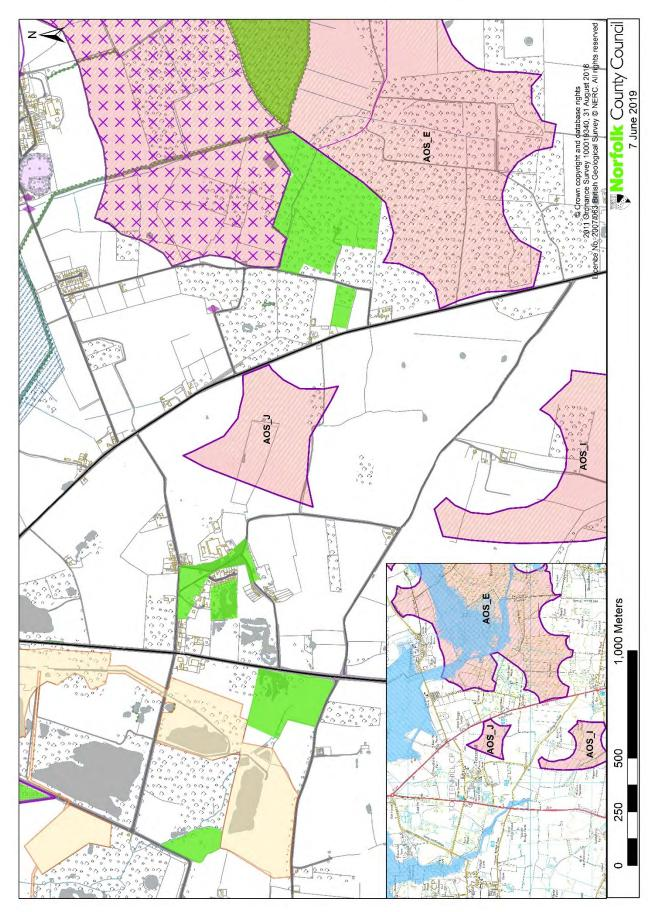
#### Area of Search: AOS E - land to the north of Shouldham (silica sand)



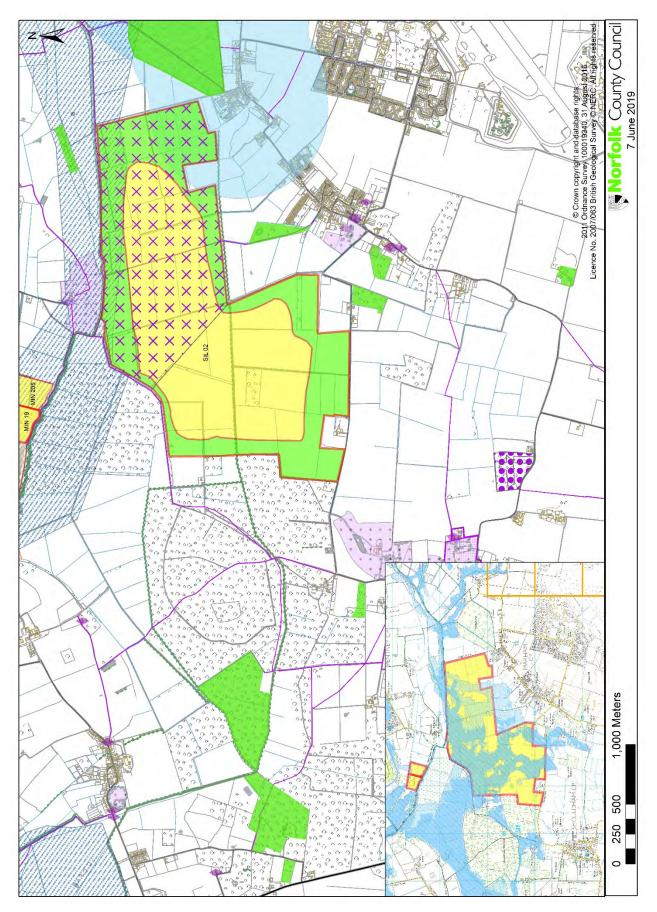




Area of Search: AOS I - land to the east of South Runcton (silica sand)

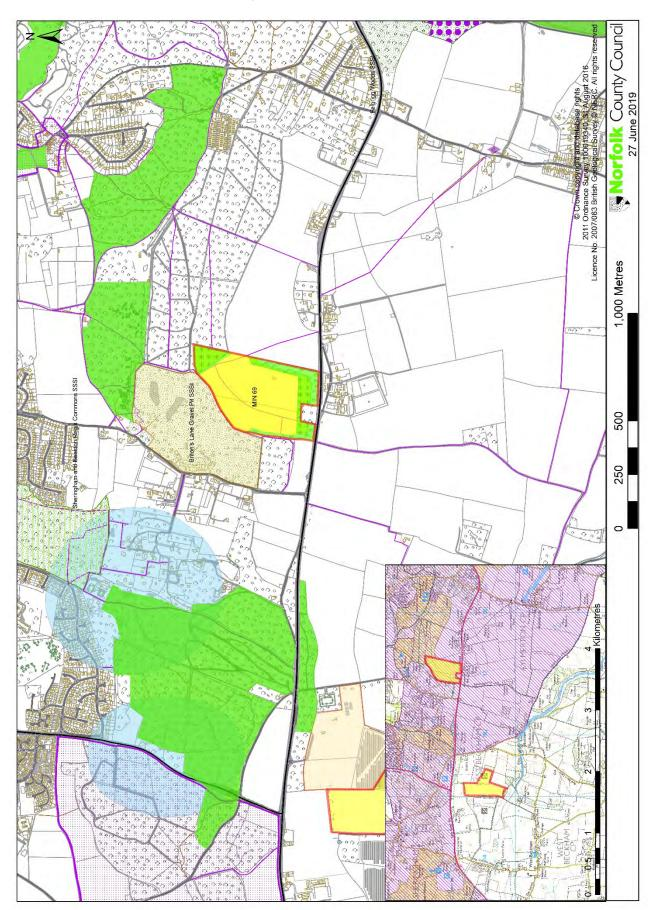


Area of Search: AOS J - land to the east of Tottenhill (silica sand)

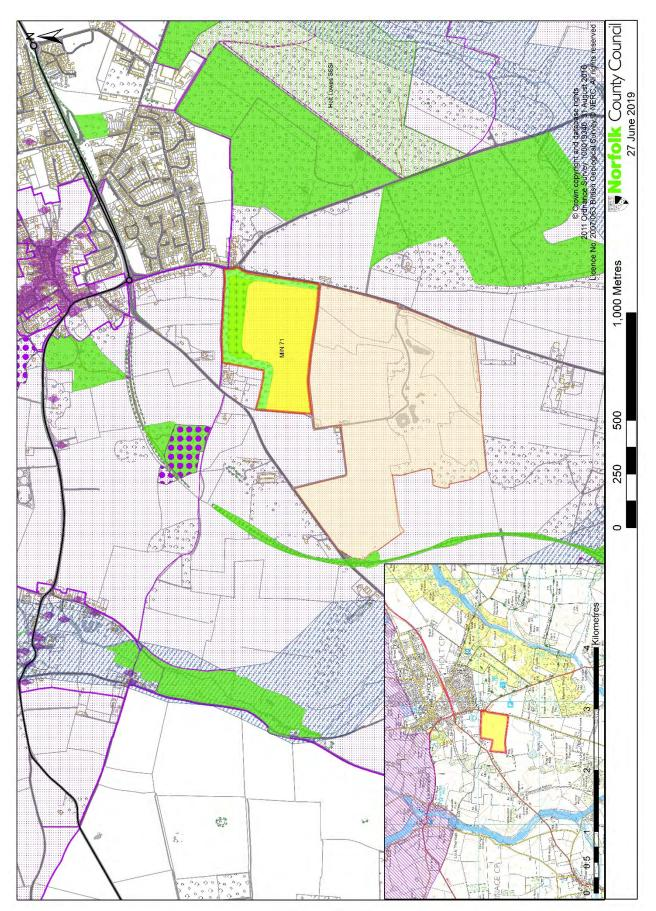


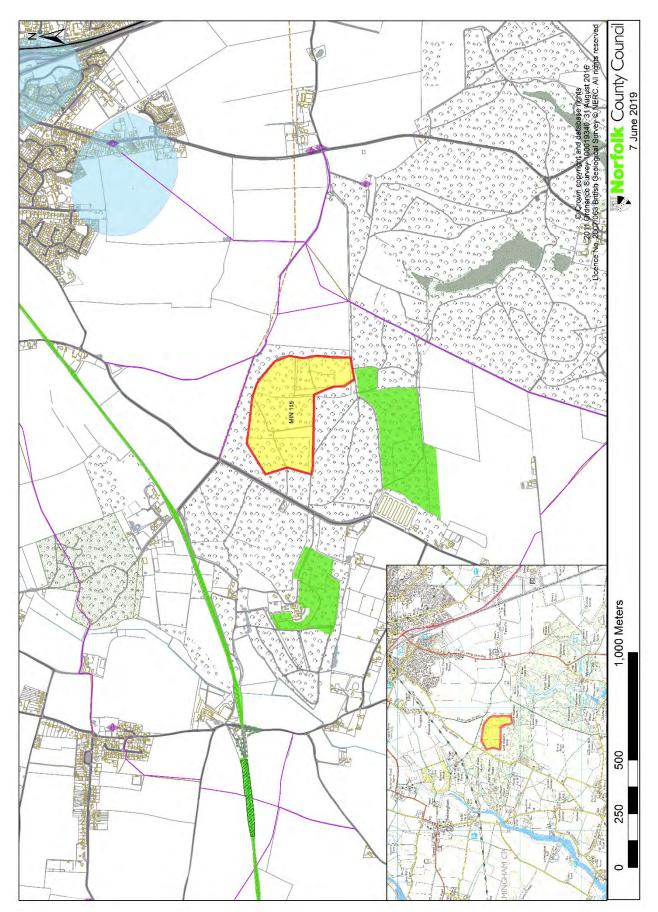
#### SIL 02 - land at Shouldham and Marham (silica sand)

MIN 69 - land north of Holt Road, Aylmerton

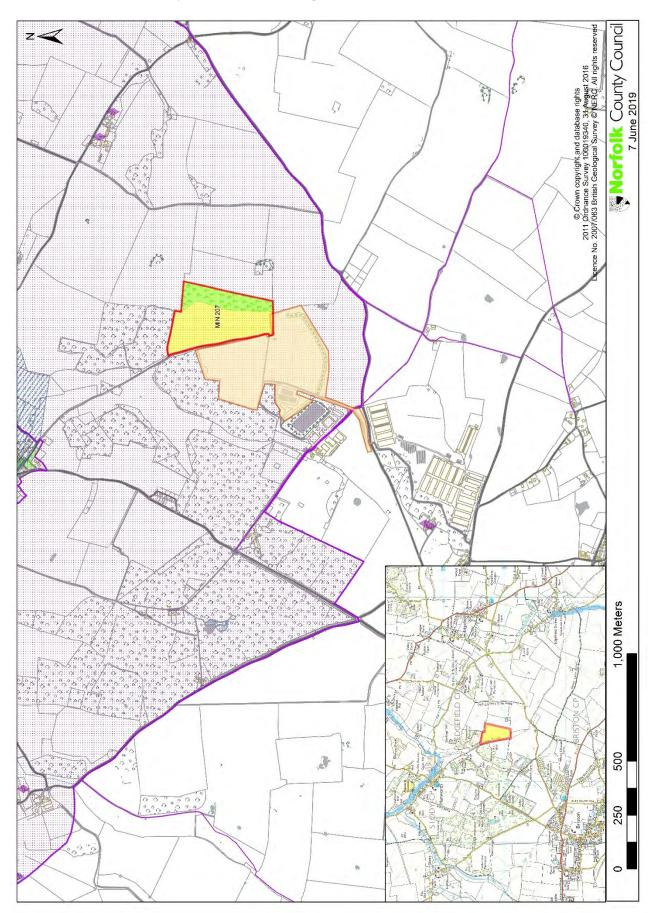


MIN 71 - land west of Norwich Road, Holt

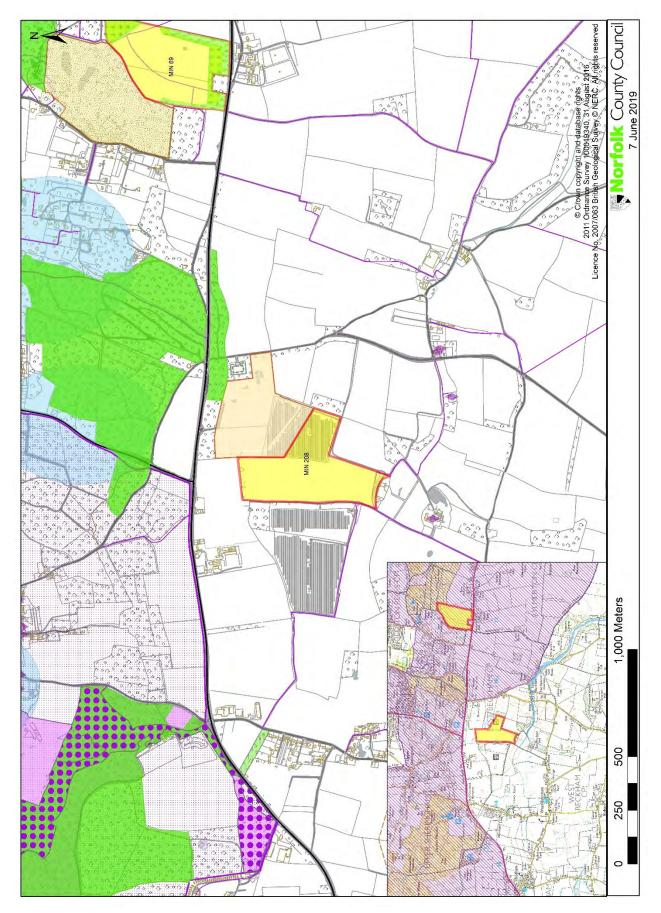




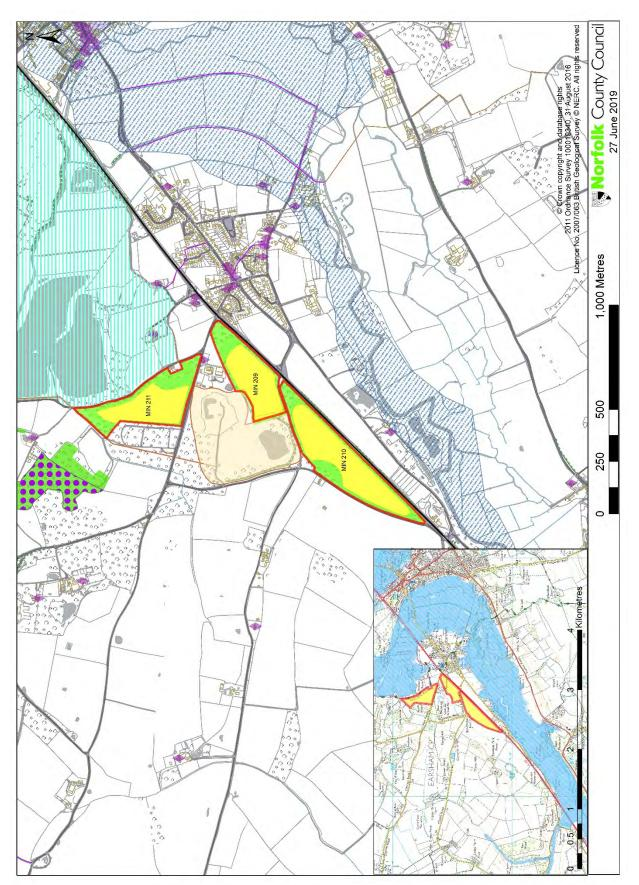
## MIN 115 - land at Lord Anson's Wood, near North Walsham



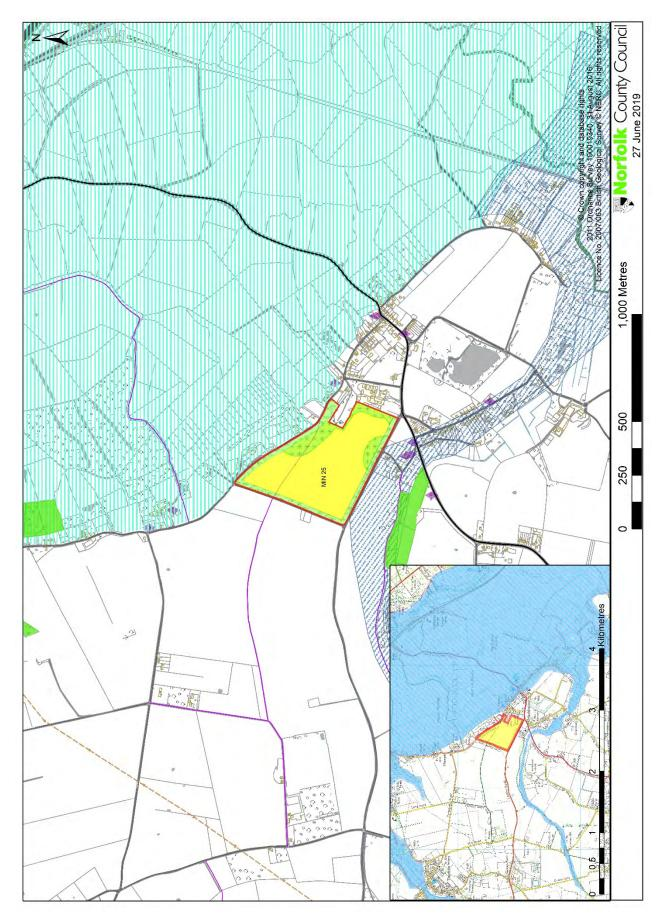
MIN 207 - land at Pinkney Field, Briston, Edgefield



MIN 208 - land south of Holt Road, East Beckham

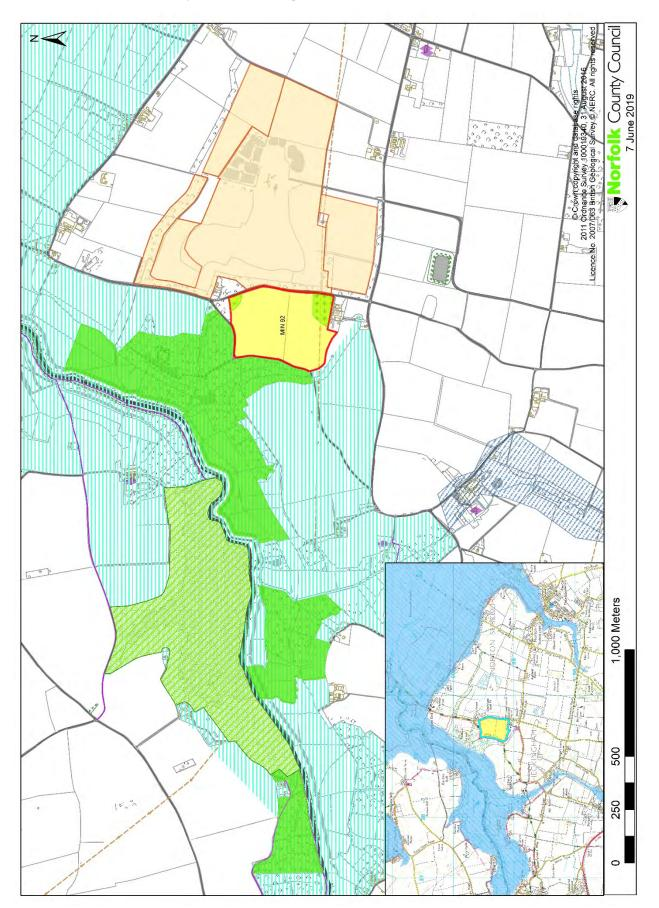


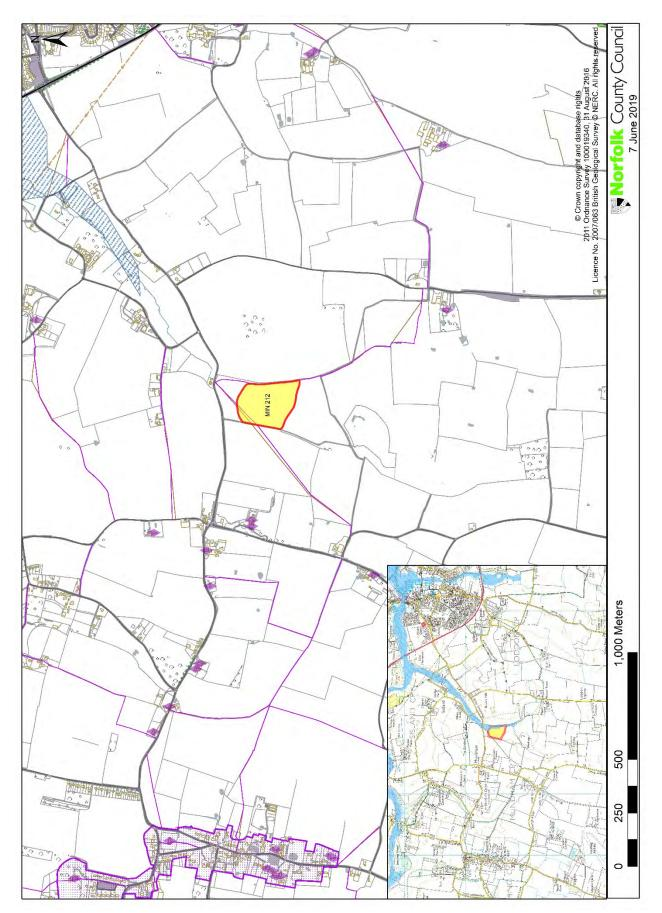
Proposed sites at Earsham: MIN 209 - land adjacent to the A143 (Extn Area 1), MIN 210 - land adjacent to the A143 (Extn Area 2), MIN 211 - land west of Bath Hills Road (Extn Area 3)





MIN 92 - land east of Ferry Lane, Heckingham





MIN 212 - land south of Mundham Road, Mundham